





## Roads, Landslides and Local Socio-ecological Resilience in Far Western Nepal


Prakash Khadka<sup>1</sup>, Wei Liu<sup>1</sup>, & Arnulf Schiller<sup>2</sup>

- 1. International Institute for Applied Systems Analysis (IIASA), AUSTRIA
- 2. Austrian Geological Survey (GBA), AUSTRIA



### Nepal - A Global Landslide Hotspot



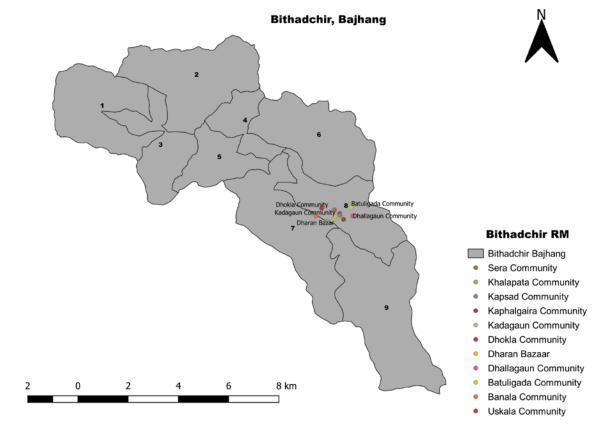


2003-2017, >26,000 landslides identified in Seti River Basin



### Development and disasters – Bithadchir, Bajhang







### Sunkuda landslides







Sunkuda Landslide area (framed with red line) with 100 m contour lines displayed on a ortho-foto (by World Imager).

## Landslide-EVO – Citizen Science for Landslide Risk Reduction and Disaster Resilience building in Mountain Regions

- Participatory and collaborative mapping
- Interviews, focus groups, and household surveys
- Geomorphology and hydro-meteorology



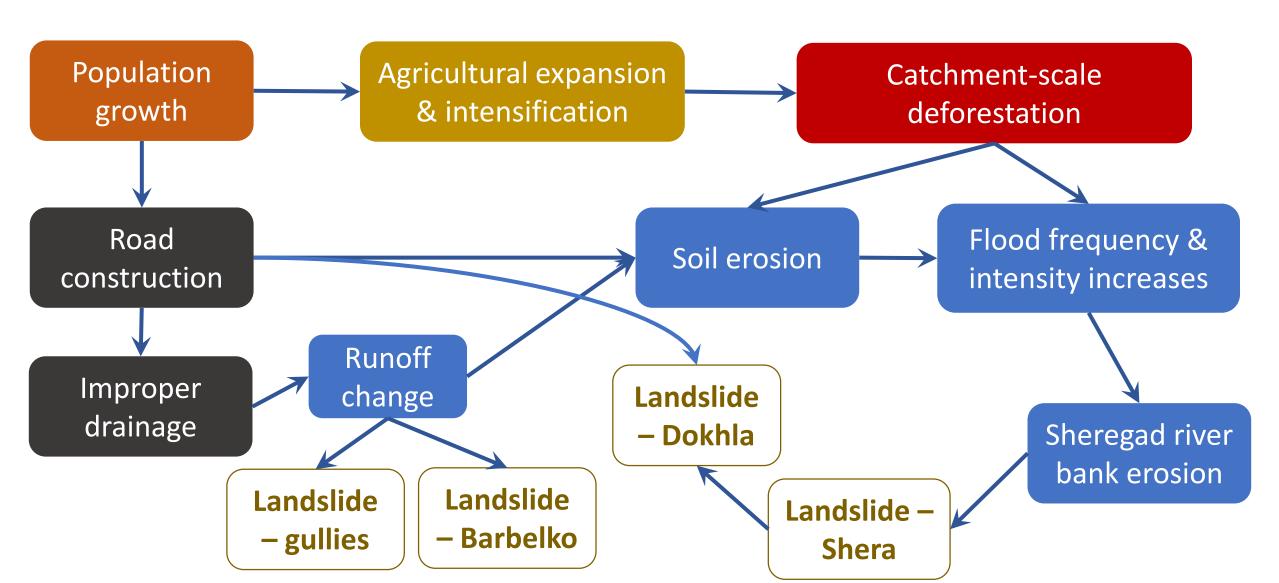
### Sunkuda, Bajhang

### Land cover and land uses






### Land use/cover changes and landslides





# Impacts, vulnerability and strategies

- Mitigation water diversion, reforestation
- Coping financial safety nets, temporary shelter
- Adaptive new livelihood (e.g., vegetable farming)
- Transformative permanent or temporary migration



### Landslides in Western Nepal in the Age of Changes

New municipalities (2017-2022) & National Disaster Risk Reduction and Management Act

### Challenges for research and practice –

- Mismatch of demand and supply
- Unsustainable land uses to meet short-term development needs
- Communicate landslide risk
- Lack of capacity

